

October 22, 2010

RECEIVED

2010 NOV -3 AM 10: 25

PA.P.U.C. SECRETARY'S BUREAU

Ms. Rosemary Chiavetta, Secretary Pennsylvania Public Utility Commission P. O. Box 3265 Harrisburg, PA 17105-3265

> Franklin County Chambersburg Borough SR 0316, Section 009 R/W DOT# 534 628 U PUC No.: A-2009-2137583 MPMS 19402

Dear Ms. Chiavetta:

Attached for approval are three copies of the revised final signed Drawings Authorizing Acquisition of Right-of-Way for State Route 0316, Section 009 R/W in Chambersburg Borough, Franklin County, consisting of sheets 1 through 12 of 12 for total of 12 sheets. Also attached are three colored copies of sheet 7 of 12 of the final Right-of-Way plans and three copies of the Property Description Tracts to be appropriated by the Commission from Norfolk Southern Railway Company.

The Department of Transportation hereby avers that a complete set of the aforesaid final drawings and a copy of the property description are being sent to the following parties of record for examination simultaneously with this submission to the Public utility Commission:

Mark J. Chappell, P.E., Chief Utilities & Right-of-Way Bureau of Design Pennsylvania Department of Transportation P.O. Box 3362 Harrisburg, PA 17105-3362

Michael S. Gillespie, P.E. Assistant District Executive – Design Engineering District 8-0 Pennsylvania Department of Transportation 2140 Herr Street Harrisburg, PA 17103-1699 Attention: Leona J. Barr Mr. Tom Bracey Norfolk Southern Corporation 1200 Peachtree Street Atlanta, GA 30309

Mr. David Wyatt Norfolk Southern Corporation 1200 Peachtree Street Atlanta, GA 30309

Mr. Randy Noe Norfolk Southern Corporation 3 Commercial Place Norfolk, VA 23510

Mr. G. Warren Elliot, Chairman Franklin County Commissioners 14 North Main St. Chambersburg, PA 17201 Mr. Eric W. Oyer, Manager Borough of Chambersburg 100 South Second Street Chambersburg, PA 17201

Mr. Mike Brown Sprint Nextel 480 Williamsport Pike, Suite 3 Martinsburg, WV 25401

Mr. Leo Hilbert, Network Engineer Sprint 122 Baltimore St. P.O. Box 896 Hanover, PA 17331

Ms. Lisa Marinelli Allegheny Power Real Estate Services 800 Cabin Hill Drive Greensburg, PA 15601

We respectfully request the approval of these plans and the subsequent issuance of a PUC Order. Should you have any questions or concerns, please feel free to contact Leona Barr at (717) 772-1734.

Sincerely,

Leona J. Barr

Acting District Grade Crossing Administrator

Engineering District 8-0

Department of Transportation

LJB/lah (Attachments)

2010 NOV -3 AM 10: 26

Norfolk Southern Railway Company 3 Commercial Place Norfolk, VA 23510-9207

Aerial Easement - #1

ALL THAT CERTAIN permanent aerial easement across lands situated in the Borough of Chambersburg, Franklin County, Pennsylvania, being more fully bounded and described as follows, to wit:

Beginning at a point 25.00' feet right of the survey and right-of-way baseline of State Route 0316 at Station 706+82 thence S 20°46'47" W a distance of 82.94 feet to a point 21' feet left of the survey and right-of-way baseline of State Route 0316 at Station 706+13 thence N 12°54'12" W a distance of 108.19 feet to a point 21' feet left of the survey and right-of-way baseline of State Route 0316 at Station 707+21 thence N 20°46'47" E a distance of 82.94 feet to a point 25.00' feet right of the survey and right-of-way baseline of State Route 0316 at Station 707+90 thence S 12°54'12" E a distance of 108.19 feet to a point 25.00' feet right of the survey and right-of-way baseline of State Route 0316 at Station 706+82 and the POINT OF BEGINNING.

Containing ± 0.1142 acres (4976.5815 sq. ft.), The above tract of land is <u>over</u> a portion of real estate which Consolidated Rail Corporation by its deed dated June 1st, 1999 and recorded in the Office of the Recorder of Deeds of Franklin County in Book 1435, Pages 524 through 575 granted and conveyed to Norfolk Southern Railway Company, the successor through merger to Pennsylvania Lines LLC.

The above described aerial easement contains \pm 0.104 acres (4543.835 sq. ft.) of legal right-of-way area within State Route 0316 converted to aerial easement.

2010 NOV -3 AH 10: 26

Highway Easement - #1

ALL THAT CERTAIN highway easement situated in the Borough of Chambersburg, Franklin County, Pennsylvania, being more fully bounded and described as follows, to wit:

Beginning at a point 21.00' feet right of the survey and right-of-way baseline of State Route 0316 at Station 707+84 thence N 12°54'12" W a distance of 337.16 feet to a point 21.00' feet right of the survey and right-of-way baseline of State Route 0316 at Station 711+21 thence along an arc 12.02 feet to the left, having a radius of 362.65 feet, the chord of which is N 80°13'31" E for a distance of 12.02 feet, to a point 33.00' feet right of the survey and right-of-way baseline of State Route 0316 at Station 711+20 thence S 12°54'12" E a distance of 70.49 feet to a point 33.00' feet right of the survey and right-of-way baseline of State Route 0316 at Station 710+50.00 thence S 24°12'48" E a distance of 101.98 feet to a point 53.00' feet right of the survey and right-of-way baseline of State Route 0316 at Station 709+50.00 thence S 16°54'27" E a distance of 90.22 feet to a point 59.30' feet right of the survey and right-of-way baseline of State Route 0316 at Station 708+60.00 thence S 19°38'53" W a distance of 26.58 feet to a point 45.00' feet right of the survey and right-of-way baseline of State Route 0316 at Station 708+37.60 thence S 5°55'46" E a distance of 41.18 feet to a point 40.00' feet right of the survey and right-of-way baseline of State Route 0316 at Station 707+96.72 thence S 20°55'50" W a distance of 26.94 feet to a point 25.00' feet right of the survey and right-of-way baseline of State Route 0316 at Station 707+74 thence N 12°54'12" W a distance of 15.64 feet to a point 25.00 feet right of the survey and right-of-way baseline of State Route 0316 at Station 707+90 thence S 20°46'47" W a distance of 7.21 feet to a point 21.00' feet right of the survey and right-of-way baseline of State Route 0316 at Station 707+84 and the POINT OF BEGINNING.

Containing ± 0.1836 acres (7996.3489 sq. ft.), The above tract of land is a portion of real estate which Consolidated Rail Corporation by its deed dated June 1st, 1999 and recorded in the Office of the Recorder of Deeds of Franklin County in Book 1435, Pages 524 through 575 granted and conveyed to Norfolk Southern Railway Company, the successor through merger to Pennsylvania Lines LLC.

2010 NOV -3 AM 10: 26

Highway Easement - #2

ALL THAT CERTAIN highway easement situated in the Borough of Chambersburg, Franklin County, Pennsylvania, being more fully bounded and described as follows, to wit:

Beginning at a point 21.00' feet right of the survey and right-of-way baseline of State Route 0316 at Station 705+98 thence N 12°54'12" W a distance of 77.85 feet to a point 21.00' feet right of the survey and right-of-way baseline of State Route 0316 at Station 706+76 thence N 20°46'47" E a distance of 7.21 feet to a point 25.00' feet right of the survey and right-of-way baseline of State Route 0316 at Station 706+82 thence S 54°40'06" E a distance of 22.52 feet to a point 40.00' feet right of the survey and right-of-way baseline of State Route 0316 at Station 706+65.00 thence S 17°18'07" E a distance of 34.66 feet to a point 43' feet right of the survey and right-of-way baseline of State Route 0316 at Station 706+30 thence S 20°46'44" W a distance of 39.05 feet to a point 21.00' feet right of the survey and right-of-way baseline of State Route 0316 at Station 705+98 and the POINT OF BEGINNING.

Containing ± 0.0284 acres (1235.6814 sq. ft.), The above tract of land is a portion of real estate which Consolidated Rail Corporation by its deed dated June 1st, 1999 and recorded in the Office of the Recorder of Deeds of Franklin County in Book 1435, Pages 524 through 575 granted and conveyed to Norfolk Southern Railway Company, the successor through merger to Pennsylvania Lines LLC.

2010 NOV -3 AN 10: 26

PA.P.U.C.

PA.P.U.C.

Temporary Construction Easement - #1

ALL THAT CERTAIN temporary construction easement situated in the Borough of Chambersburg, Franklin County, Pennsylvania, being more fully bounded and described as follows, to wit:

Beginning at a point 25.00' feet right of the survey and right-of-way baseline of State Route 0316 at Station 706+82 thence N 12°54'12" W a distance of 40.36 feet to a point 25' feet right of the survey and right-of-way baseline of State Route 0316 at Station 707+22 thence N 20°55'50" E a distance of 21.55 feet to a point 37' feet right of the survey and right-of-way baseline of State Route 0316 at Station 707+40 thence S 12°54'12" E a distance of 40.06 feet to a point 37' feet right of the survey and right-of-way baseline of State Route 0316 at Station 707+00 thence S 17°48'09" E a distance of 35.13 feet to a point 40.00' feet right of the survey and right-of-way baseline of State Route 0316 at Station 706+65.00 thence N 54°40'06" W a distance of 22.52 feet to a point 25.00' feet right of the survey and right-of-way baseline of State Route 0316 at Station 706+82 and the POINT OF BEGINNING.

Containing \pm 0.0165 acres (719.8288 sq. ft.), The above tract of land is a portion of real estate which Consolidated Rail Corporation by its deed dated June 1st, 1999 and recorded in the Office of the Recorder of Deeds of Franklin County in Book 1435, Pages 524 through 575 granted and conveyed to Norfolk Southern Railway Company, the successor through merger to Pennsylvania Lines LLC.

PA.P.U.C.

Temporary Construction Easement - #2

ALL THAT CERTAIN temporary construction easement situated in the Borough of Chambersburg, Franklin County, Pennsylvania, being more fully bounded and described as follows, to wit:

Beginning at a point 21' feet left of the survey and right-of-way baseline of State Route 0316 at Station 706+54 thence S 12°54'12" E a distance of 40.75 feet to a point 21' feet left of the survey and right-of-way baseline of State Route 0316 at Station 706+13 thence S 20°46'47" W a distance of 56.48 feet to a point 52' feet left of the survey and right-of-way baseline of State Route 0316 at Station 705+66 thence N 22°36'26" W a distance of 9.93 feet to a point 54' feet left of the survey and right-of-way baseline of State Route 0316 at Station 705+76 thence N 4°32'32" E a distance of 56.70 feet to a point 37' feet left of the survey and right-of-way baseline of State Route 0316 at Station 706+30 thence N 20°55'50" E a distance of 28.74 feet to a point 21' feet left of the survey and right-of-way baseline of State Route 0316 at Station 706+54 and the POINT OF BEGINNING.

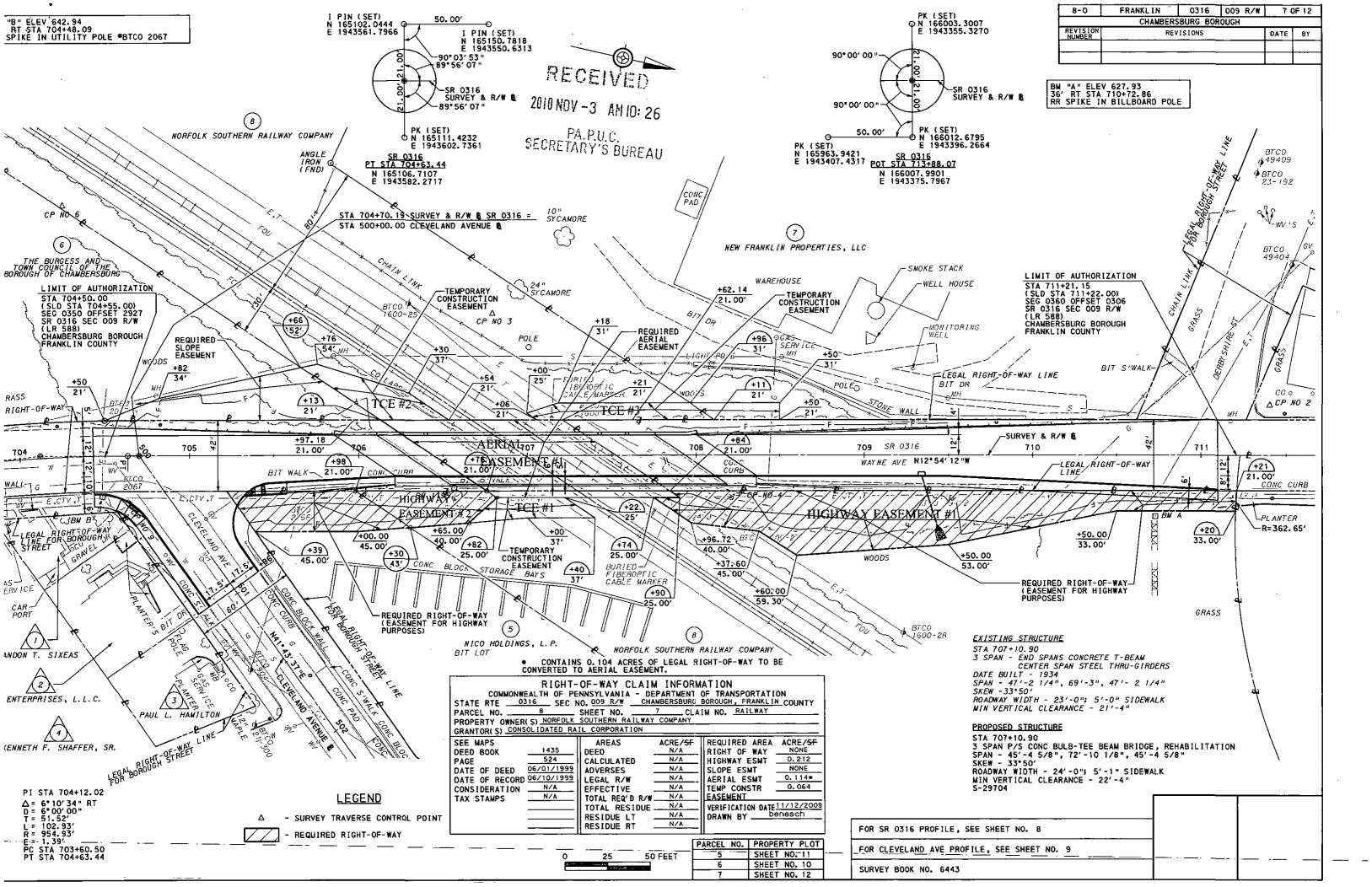
Containing ± 0.0251 acres (1094.9593 sq. ft.), The above tract of land is a portion of real estate which Consolidated Rail Corporation by its deed dated June 1st, 1999 and recorded in the Office of the Recorder of Deeds of Franklin County in Book 1435, Pages 524 through 575 granted and conveyed to Norfolk Southern Railway Company, the successor through merger to Pennsylvania Lines LLC.

Temporary Construction Easement - #3

ALL THAT CERTAIN temporary construction easement situated in the Borough of Chambersburg, Franklin County, Pennsylvania, being more fully bounded and described as follows, to wit:

Beginning at a point 21' feet left of the survey and right-of-way baseline of State Route 0316 at Station 708+11 thence S 12°54'12" E a distance of 105.40 feet to a point 21' feet left of the survey and right-of-way baseline of State Route 0316 at Station 707+06 thence S 20°55'50" W a distance of 7.18 feet to a point 25' feet left of the survey and right-of-way baseline of State Route 0316 at Station 707+00 thence N 30°51'36" W a distance of 19.46 feet to a point 31' feet left of the survey and right-of-way baseline of State Route 0316 at Station 707+18 thence N 12°54'12" W a distance of 77.85 feet to a point 31' feet left of the survey and right-of-way baseline of State Route 0316 at Station 707+96 thence N 20°46'47" E a distance of 18.03 feet to a point 21' feet left of the survey and right-of-way baseline of State Route 0316 at Station 708+11 and the POINT OF BEGINNING.

Containing ± 0.0223 acres (971.2005 sq. ft.), The above tract of land is a portion of real estate which Consolidated Rail Corporation by its deed dated June 1st, 1999 and recorded in the Office of the Recorder of Deeds of Franklin County in Book 1435, Pages 524 through 575 granted and conveyed to Norfolk Southern Railway Company, the successor through merger to Pennsylvania Lines LLC.



SECRETARY

FEDERA	L PRO	JECT NO.	Q100X0831	30				
	DISTRICT	COUNTY	TOWNSHIP	BOROUGH	ROUTE	SECTION	TOTAL	SHEETS
$D \wedge A$		FRANKL IN		CHAMBERSBURG	0316	009 R/W		
BUU	0_ ^		3"	1	·]]	')
	0-0		V . 1				1	_
						<u> </u>		
				WBS ELEMENT				
		T /D CYC	WO - FCDI	P PHA SECTIO	N O	RG.	PRG.	PC

MPMS NO. 19402

SR 0316 PREVIOUSLY KNOWN AS LR 588

P 5 0 0 3 1 6 0 6 0 0 9 0 8 3 0 2 2 1 1

COMMONWEALTH OF PENNSYLVANIA



DEPARTMENT OF TRANSPORTATION

DRAWINGS AUTHORIZING ACQUISITION RIGHT-OF-WAY

FOR

0316 SECTION 009 R/W STATE ROUTE_

FRANKLIN COUNTY

704+50.00 TO STA 711+21.15 | LENGTH 671.15 FT 0.127 MI FROM SEG 0350 OFFSET 2947 TO SEG 0360 OFFSET 0326

THE PUBLIC UTILITY COMMISSION SHALL APPROPRIATE PROPERTY IN APPLICATION DOCKET NO. A-2009-2137583 BETWEEN STATION 705+65.78 AND STATION 711+21.15 PURSUANT TO THE PROVISIONS OF SECTION 2702(b) OF THE ACT OF JULY 1, 1978, P.L. 598, NO. 116 (66 P.S. SECTION 2702).

THIS PLAN PREPARED PURSUANT TO SECTION 2003(e) OF THE ADMINISTRATIVE CODE, AS AMENDED, 71 P.S. SECTION 513(e) AND SECTION 302(b)(3) OF THE EMINENT DOMAIN CODE, 26 Pg.C.S., SECTION 302(b)(3).

DESIGN DESIGNATION

TRAFFIC DATA

- 10.366 (2010) CURENT ADT DESIGN YEAR ADT - 12,901 (2030)

DHV - 1161 (K=9%) - 55% - 3%

RECORDED IN THE OFFICE FOR THE RECORDING OF DEEDS, ETC. IN

WITNESS MY HAND AND NOTARIAL SEAL

COMMONWEALTH OF PENNSYLVANIA

BEFORE ME, A NOTARY PUBLIC, PERSONALLY

OF TRANSPORTATION, WHO ACKNOWLEDGED THE WITHIN PLAN, COMPRISING SEPARATE SHEETS, TO BE AN OFFICIAL PLAN OF THE

PENNSYLVANIA DEPARTMENT OF TRANSPORTATION AND DESIRED THAT THE SAME BE RECORDED AS

PREPARED BY: PENNONI ASSOCIATES INC. 1215 MANOR DRIVE

SUITE 100 MECHANICSBURG, PA 17055



PROJECT MANAGER DATE: November 1, 2010 DISTRICT EXECUTIVE DEPUTY SECRETARY

DATE: 10/29/200

(ON BEHALF OF THE GOVERNOR AS WELL AS HIMSELF)

DESIGN SPEED

POSTED SPEED

PAVEMENT WIDTH

SHOULDER WIDTH

HIGHWAY CLASSIFICATION - URBAN PRINCIPAL ARTERIAL

- 35 MPH

- 35 MPH

- 2 x 12'-0"

- 0' to 10'

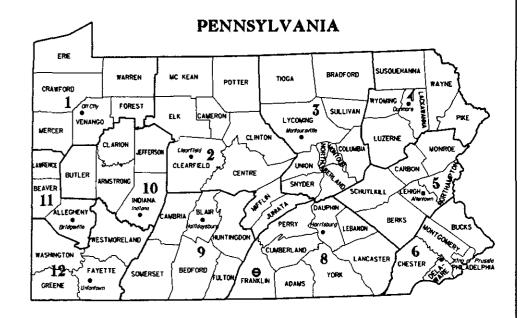
SHEET INDEX

O.,	
DESCRIPTION	SHEET
TITLE SHEET	1
INDEX MAP	2
LOCATION MAP	3
AERIAL EASEMENT NOTES	4
SUMMARY OF PROJECT COORDINATES	5
TYPICAL SECTIONS	6
PLAN SHEET	7
PROFILE SHEETS	8 - 9
PROPERTY PLOT PLANS	10 - 12

TABULATION OF SEGMENT EQUALITIES

SR 316 SEG 0360 OFFSET 0000 = STA 707+95.00 = SLD STA 707+28 SEG 0350 OFFSET 3292 = STA 707+95.00 = SLD STA 707+28

DISTRICT	COUNTY	ROUTE	SECTION	SHEET		
8-0	FRANKLIN	0316	009 R/W	2 (F 12	
CHAMBERSBURG BOROUGH						
REVISION NUMBER	RE	REVISIONS			BY	
1						



8 DISTRICT
• DISTRICT OFFICE
• PROJECT LOCATION

LIST OF PROPERTY OWNERS

BRANDON T. SIXEAS

C.K. ENTERPRISES, L.L.C.

PAUL L. HAMILTON AND MARTHA C. HAMILTON

KENNETH F. SHAFFER, SR. AND EDELTRUD J. SHAFFER

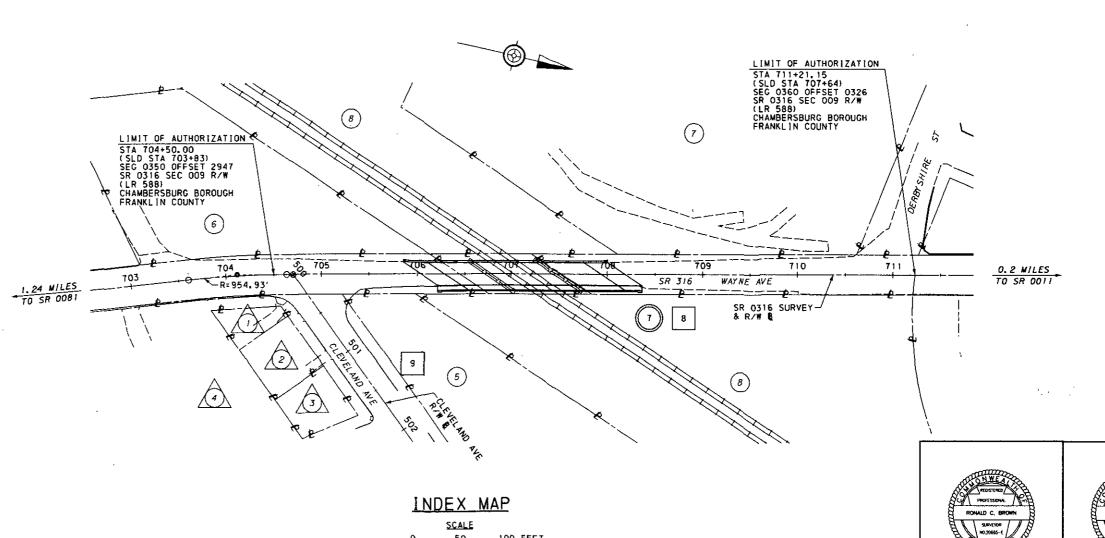
5) NICO HOLDINGS, L.P.

6 THE BURGESS AND TOWN COUNCIL OF THE BOROUGH OF CHAMBERSBURG

7 NEW FRANKLIN PROPERTIES, LLC

8 NORFOLK SOUTHERN RAILWAY COMPANY

LEGEND				
0	PLAN VIEW SHEET NUMBER			
	PROFILE SHEET NUMBER			
0	PARCEL IDENTIFICATION NUMBER			
	PARCEL INDENTIFICATION NUMBER - NO TAKE			



LIST OF PUBLIC UTILITIES

CHAMBERSBURG BOROUGH 100 S. 2ND ST PO BOX 1009 CHAMBERSBURG, PA 17201 ATTN: KEN WEAVER (717) 264-5151

COMCAST CABLE COMMUNICATIONS, INC 339 BALTIMORE RD SHIPPENSBURG, PA 17257 ATTN: MARK ADAMS 1-866-804-4803

ELANTIC NETWORKS INC. 2134 W. LABURNUM AVE. RICHMOND, VA 23227 ATTN: CONI DUFF (804) 422-4100

EMBARQ 160 UNIONVILLE RD BUTLER, PA 16001 ATTN» MICHAEL MONTAG (866) 407-6514

GUILFORD WATER AUTHORITY 115 SPRING VALLEY ROAD CHAMBERSBURG, PA 17202 ATTN: GARY YEAGER (717) 263-2813

SPRINT COMMUNICATIONS CO LP 2126 FILMORE AVE. ERIE, PA 16506 ATTN: JESSICA REVELLE

TABULATION OF OVERALL AND AUTHORIZATION LENGTH

STA 704+50.00 TO STA 711+21.15 = 671.15 FT = 0.127 M1

LIST OF EQUALITIES

NONE

GENERAL NOTES

THE LEGAL RIGHT-OF-WAY ON SR 0316 (WAYNE AVENUE), FORMERLY LR 588, FROM STA 704+50.00 TO STA 711+21.15 IS 42 FEET IN WIDTH, BASED ON PLAN OF LR 588, SIGNED ON DECEMBER 16, 1937.

THE LEGAL RIGHT-OF-WAY WIDTH OF CLEVELAND AVENUE IS 60 FEET IN WIDTH, BASED ON A PLAN OF LOTS PREPARED BY THOMAS MICHAEL ENGLERTH, SURVEYOR RECORDED DECEMBER 3. 1980 IN FRANKLIN COUNTY, PENNSYLVANIA DEED BOOK VOLUME 288C, PAGE 17.

SR 0316 FORMERLY KNOWN AS LR 588.

THE HALF CIRCLED NUMBER INDICATES A SCALED DIMENSION.



HORIZONTAL CONTROL IS BASED ON A MODIFIED GRID SYSTEM RELATIVE TO THE PENNSYLVANIA STATE PLANE COORDINATE SYSTEM (SOUTH ZONE) NAD83 BY THE FOLLOWING EQUATION: (MODIFIED NORTHING OR EASTING + 50,000) MULTIPLIED BY THE COMBINED GRID FACTOR = 0,99997680,

ELEVATIONS ARE BASED ON NAVD88.

ALL CURVES ARE BASED ON ARC DEFINITION.

LIMIT OF SLOPE ----C----F

THERE ARE NO NAVIGABLE STREAMS WITHIN THIS PROJECT.

ALL REQUIRED RIGHT-OF-WAY FOR THIS PROJECT SHALL BE ACQUIRED AS EASEMENT FOR HIGHWAY PURPOSES. AREAS, IF ANY, NOT TO BE ACQUIRED AS EASEMENT FOR HIGHWAY PURPOSES SHALL BE ACQUIRED IN THE LESSER ESTATE OR INTEREST NOTED ON THE PLAN SHEET.

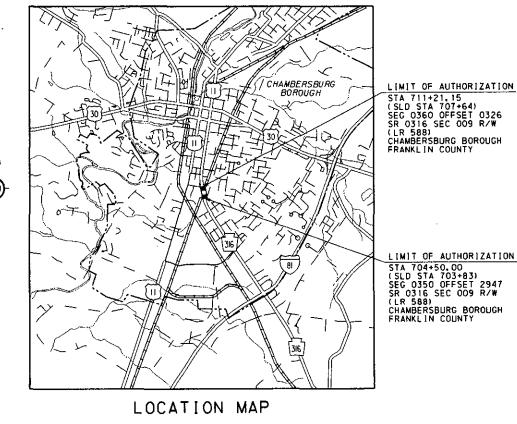
TEMPORARY CONSTRUCTION EASEMENT. AN EASEMENT TO USE THE LAND AS NECESSARY DURING CONSTRUCTION OF THE PROJECT. THE EASEMENT IS REQUIRED ONLY UNTIL THE CONSTRUCTION OR WORK INDICATED BY THE PLAN IS COMPLETED, UNLESS SOONER RELINQUISHED IN WRITING BY THE DEPARTMENT.

SLOPE EASEMENT. AN EASEMENT FOR THE SUPPORT AND PROTECTION OF THE HIGHWAY, INCLUDING THE RIGHT TO CONSTRUCT, INSPECT, MAINTAIN, REPAIR, RECONSTRUCT AND ALTER DRAINAGE FACILITIES AND THE CONTOUR OF THE LAND. THE EASEMENT SHALL NOT PREVENT THE PROPERTY OWNER FROM MAKING ANY LEGAL USE OF THE AREA WHICH IS NOT DETRIMENTAL TO THE NECESSARY SUPPORT AND PROTECTION OF THE HIGHWAY RIGHT-OF-WAY AND THE SAFETY OF THE TRAVELING PUBLIC.

THE FILING OF THIS PLAN IS NOT A CONDEMNATION OF THE PROPERTIES DESIGNATED THEREIN AND DOES NOT IN ANY MANNER WHATSOEVER RESTRICT THE USE OR DISPOSAL THEREOF. AUTHORIZATION TO CONDEMN UNDER THIS PLAN EXTENDS FOR ONLY ONE YEAR FROM THE DATE OF THE SECRETARY'S SIGNATURE INITIALLY AUTHORIZING ACQUISITION OR SUBSEQUENTLY REVISING THE PLAN OR REAUTHORIZING ACQUISITION THEREUNDER.

ALL PROPERTIES ARE PLOTTED FROM DEEDS OF RECORD, RECORDED SUBDIVISION OR LOT PLANS, OR FROM FIELD SURVEY. PROPERTY LINES WERE SURVEYED ONLY WHEN DETERMINED NECESSARY BY THE PROFESSIONAL LAND SURVEYOR RESPONSIBLE FOR THE PROJECT. PROPERTY LINES NOT ESTABLISHED BY FIELD SURVEY WERE PLOTTED BASED ON EXISTING TOPOGRAPHICAL FEATURES AND LIMITED FIELD DATA.

LEGAL RIGHT-OF-WAY CONVERTED TO AERIAL EASEMENT. PROPERTY IN WHICH THE DEPARTMENT (NTENDS TO VACATE ITS EXISTING SURFACE EASEMENT FOR HIGHWAY PURPOSES AND RETAIN AN AERIAL EASEMENT AS DEFINED ELSEWHERE ON THIS PLAN, SUBJECT TO THE APPROVAL OF THIS PLAN BY THE GOVERNOR, THE FILING OF THIS PLAN AS A PUBLIC RECORD IN THE OFFICE OF THE DEPARTMENT AND THE RECORDING OF THIS PLAN IN THE COUNTY RECORDER OF DEEDS OFFICE, THIS NOTE SHALL CONSTITUTE AN ORDER OF VACATION PURSUANT TO SECTION 210 OF THE STATE HIGHWAY LAW, 36 P.S. SECTION 670-210, AS TO THE SURFACE EASEMENT FOR HIGHWAY PURPOSES, EFFECTIVE WHEN THE CONSTRUCTION IS COMPLETED.



<u>LEGEND</u>

SCALE IN MILES

PROJECT
STATE HIGHWAY

- TOWNSHIP ROAD (CITY OR BOROUGH STREET)

CALL BEFORE YOU DIG!

PENNSYLVANIA LAW REQUIRES

DAYS IN DESIGN STAGE - STOP CALL

POCS SERIAL NUMBER

20083661183

SYSTEM, INC.

811 or 1-800-242-1776

3 WORKING DAYS NOTICE FOR CONSTRUCTION PHASE AND 10 WORKING

— DETOUR

RONALD C. BROWN



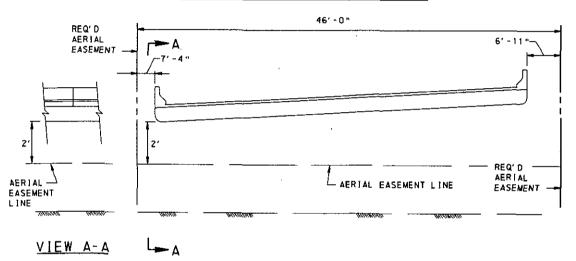
FILE NAME: MAYPROJECTS/DEIN/DEIN/002 (SR 0316-009)/DESIGN/CT/Right-of-W

DISTRICT	COUNTY	ROUTE	TE SECTION		EET
8-0	FRANKLIN 0316 009 R/W			4 OF 12	
CHAMBERSBURG BOROUGH					
REVISION NUMBER	REV1S10NS			DATE	BY

AERIAL EASEMENT NOTES:

- 1) WHERE AN AERIAL EASEMENT IS ACQUIRED, IT SHALL INCLUDE AN EASEMENT IN THE AIR FOR THE ACCOMMODATION OF THE ELEVATED HIGHWAY STRUCTURE UNLIMITED IN VERTICAL DIMENSION ABOVE THE STRUCTURE, A SURFACE EASEMENT UNLIMITED IN VERTICAL DIMENSION FOR THE ACCOMMODATION OF PIERS AND OTHER APPURTENANCES AND A TEMPORARY EASEMENT FOR CONSTRUCTION PURPOSES INCLUDING THE STORAGE OF MATERIALS DURING CONSTRUCTION FOR THE ENTIRE AREA. THE FOLLOWING LIMITATIONS SHALL BE IMPOSED ON THE PROPERTY BENEATH THE AREA AFFECTED BY THE AERIAL EASEMENT.
- 2) NO USE SHALL BE MADE OF THE PROPERTY WHICH SHALL ENDANGER THE STRUCTURE OR THE HEALTH, SAFETY OR WELFARE OF THE TRAVELING PUBLIC.
- 3) NO FLAMMABLE, EXPLOSIVE, DANGEROUS OR HAZARDOUS MATERIAL SHALL BE USED, PLACED OR STORED ON THE PROPERTY.
- 4) NO BUILDING OR OTHER FACILITY SHALL BE CONSTRUCTED ON THE PROPERTY WITHOUT PRIOR AUTHORITY OF THE DEPARTMENT OF TRANSPORTATION. IF AND WHEN SUCH AUTHORITY IS GRANTED, THE PLANS FOR THE BUILDING OR FACILITY AND CONSTRUCTION METHODS SHALL BE SUBJECT TO THE APPROVAL OF THE DEPARTMENT OF TRANSPORTATION.
- 5) NO INTERFERENCE SHALL BE MADE WITH THE RIGHT OF THE DEPARTMENT OF TRANSPORTATION TO ENTER UPON THE PROPERTY FOR THE PURPOSES OF INSPECTION, MAINTENANCE, REPAIR, PAINTING, RECONSTRUCTION OR ALTERATION OF THE STRUCTURE OR APPURTENANCES. MOVEABLE ITEMS MAY HAVE TO BE REMOVED BY THE OWNER DURING SOME OR ALL OF THE ABOVE OPERATIONS.
- 6) ANY SUBSTANTIAL CHANGE IN PROPERTY USE TO BE MADE SUBSEQUENT TO THE ACQUISITION OF THE EASEMENT SHALL BE SUBJECT TO THE APPROVAL OF THE DEPARTMENT OF TRANSPORTATION.
- 7) THE NOTES ON THESE DRAWINGS SHALL NOT BE CONSTRUED AS LIMITING OR INTERFERING IN ANY WAY WITH THE PRESENT AND FUTURE OPERATION, USE, MAINTENANCE, REPAIR, RENEWAL, CHANGE, ADDITION, BETTERMENT OR ALTERATION OF THE RAILROAD AND ITS SUPPORTING FACILITIES.

AERIAL EASEMENT SKETCH



SKETCH SHOWING ESTATE TO BE ACQUIRED FOR A LIMITED AERIAL EASEMENT

USE OF AIRSPACE BENEATH THE ESTABLISHED GRADELINE OF THE HIGHWAY SHALL PROVIDE SUFFICIENT VERTICAL AND HORIZONTAL CLEARANCES FOR THE CONSTRUCTION, OPERATION, MAINTENANCE, VENTILATION AND SAFETY OF THE HIGHWAY FACILITY. THE ESTATE ACQUIRED ABOVE THE AERIAL EASEMENT LINE MAY BE ENTERED ON BY MOVING VEHICLES SUCH AS TRUCKS OR RAILROAD ROLLING STOCK.





SUMMARY OF PROJECT COORDINATES

BASED ON A MODIFIED GRID COORDINATE SYSTEM

	≱	STATION	POINT	COORD	BEARING	
16	R/W	STATION	LOTAL	NORTH	EAST	BEARING
031	ంద	700+95.00	POT	164756.8892	1943697.4022	
0	> 60	703+60.50	PC	165007.8081	1943610.6153	N19°04'46"W
~	SURVE	704+12.02	PI	165056. 4948	1943593.7757	
SR	5	704+63.44	PT	165106,7107	1943582.2717	N12°54' 12 "W
	L/S	713+88.07	POT	166007.9901	1943375.7967	
Z.		500+00.00	POT	165113, 2958	1943580.7631	N41*43' 37"W
۲ کے	<u>,</u>	502+36.66	POT	165289.9198	1943738.2778	א זכ כד ורח
닖	žŢ.					
٤٣			<u> </u>			
ш;	7 L					
CLEVEL AND	-					
_						ļ

NOTE:

FOUR (4) PLACE COORDINATES ARE FOR COMPUTATIONAL PURPOSES ONLY AND DO NOT IMPLY PRECISION BEYOND TWO (2) PLACES.

SURVEY CONTROL POINT COORDINATES

BASED ON A MODIFIED GRID COORDINATE SYSTEM

CONTROL	YVOF	COORDINATES		
NUMBER	TYPE	NORTH ING	EASTING	
CP NO 1	IRON PIN	166170.9951	1943339.8768	
CP NO 2	IRON PIN	165760, 3313	1943402. 31 18	
CP NO 3	IRON PIN	165298.2558	1943452. 2939	
CP NO 4	IRON PIN	165467.1060	1943519.6344	
CP NO 5	IRON PIN	165724.2138	1943647.1065	
CP NO 6	IRON PIN	165036.1086	1943446.5647	
CP NO 7	IRON PIN	164873.9821	1943631.9810	
CP NO 8	IRON PIN	164596. 2469	1943728.8920	
CP NO 9	IRON PIN	165113.8525	1943617.8232	
CP NO 12	IRON PIN	165441.1861	1943815.1500	

IOTE: FOUR (4) PLACE COORDINATES ARE FOR COMPUTATIONAL PURPOSES ONLY AND DO NOT IMPLY PRECISION BEYOND TWO (2) PLACES.

TABULATION OF REQUIRED RIGHT-OF-WAY BREAK POINTS

BASED ON A MODIFIED GRID COORDINATE SYSTEM

STATION	OFFEET	COORE	INATES	
STATION	OFFSET	NORTH1NG	EASTING	
705+39	45.00' RT	165190, 4546	1943609. 2524	
706+00.00	45.00' RT	165249.8736	1943595.6401	
706+65.00	40.00' RT	165312.1157	1943576, 2515	
706+82	25.00' RT	165325, 1392	1943557.8793	
706+76	21.00' RT	165318.3959	1943555. 3205	
707+84	21.00' RT	165423.7722	1943531.1798	
707+90	25.00' RT	165430.5171	1943533. 7382	
707+74	25.00' RT	165415.3495	1943537.2129	
707+96.72	40.00' RT	165440.5120	1943546, 8370	
708+37.60	45.00' RT	165481.4718	1943542.5830	
708+60.00	59.30' RT	165506.5014	1943551.5194	
709+50.00	53.00' RT	165592.8220	1943525.2810	
710+50.00	33.00' RT	165685.8307	1943483.4554	
711+20	33.00' RT	165754.5401	1943467, 7147	
711+21	21.00' RT	165752.4998	1943455, 8712	

NOTE: FOUR (4) PLACE COORDINATES ARE FOR COMPUTATIONAL PURPOSES ONLY AND DO NOT IMPLY PRECISION BEYOND TWO (2) PLACES.





ROUTE SECTION

0316 009 R/W

CHAMBERSBURG BOROUGH

SHEET

5 OF 12

DATE BY

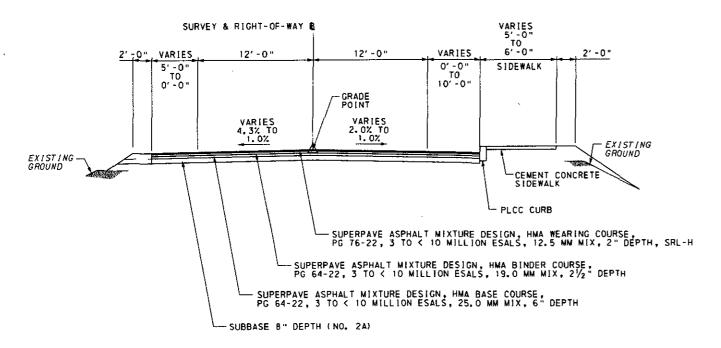
DISTRICT

8-0

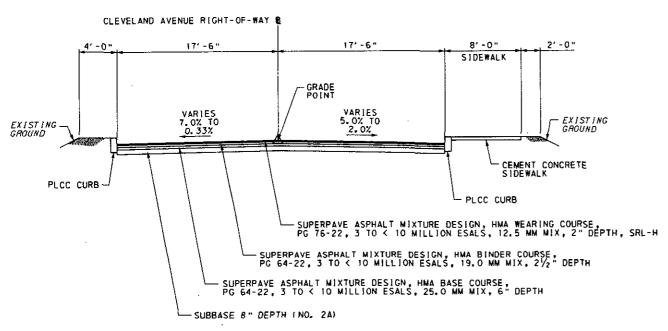
FRANKLIN

PILE'NAME: ms/projects/dein/deini002 (sr 03:6-009)/design/cr/rig

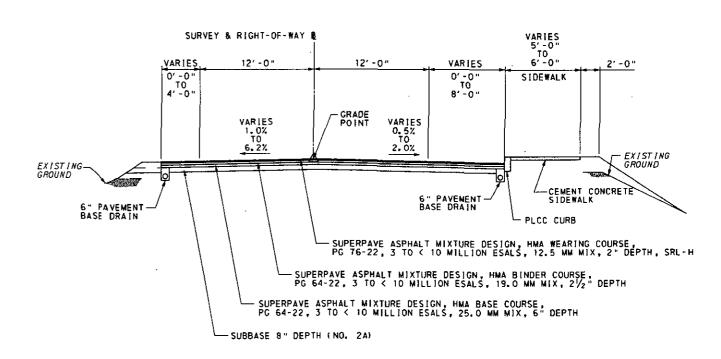
DISTRICT	COUNTY ROUTE SECTION			SHEET		
8-0	FRANKL IN	0316	009 R/W	R/W 6 0F 12		
	CHAMBER	SBURG BO	ROUGH			
REVISION NUMBER					BY	
				1		



TYPICAL SECTION SR 0316

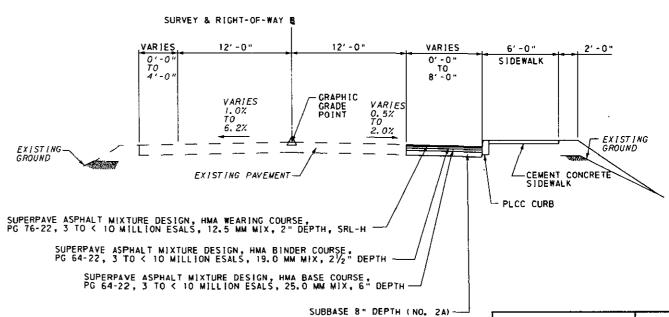


TYPICAL SECTION CLEVELAND AVENUE STA 500+25.00 TO STA 500+96.80



TYPICAL SECTION SR 0316

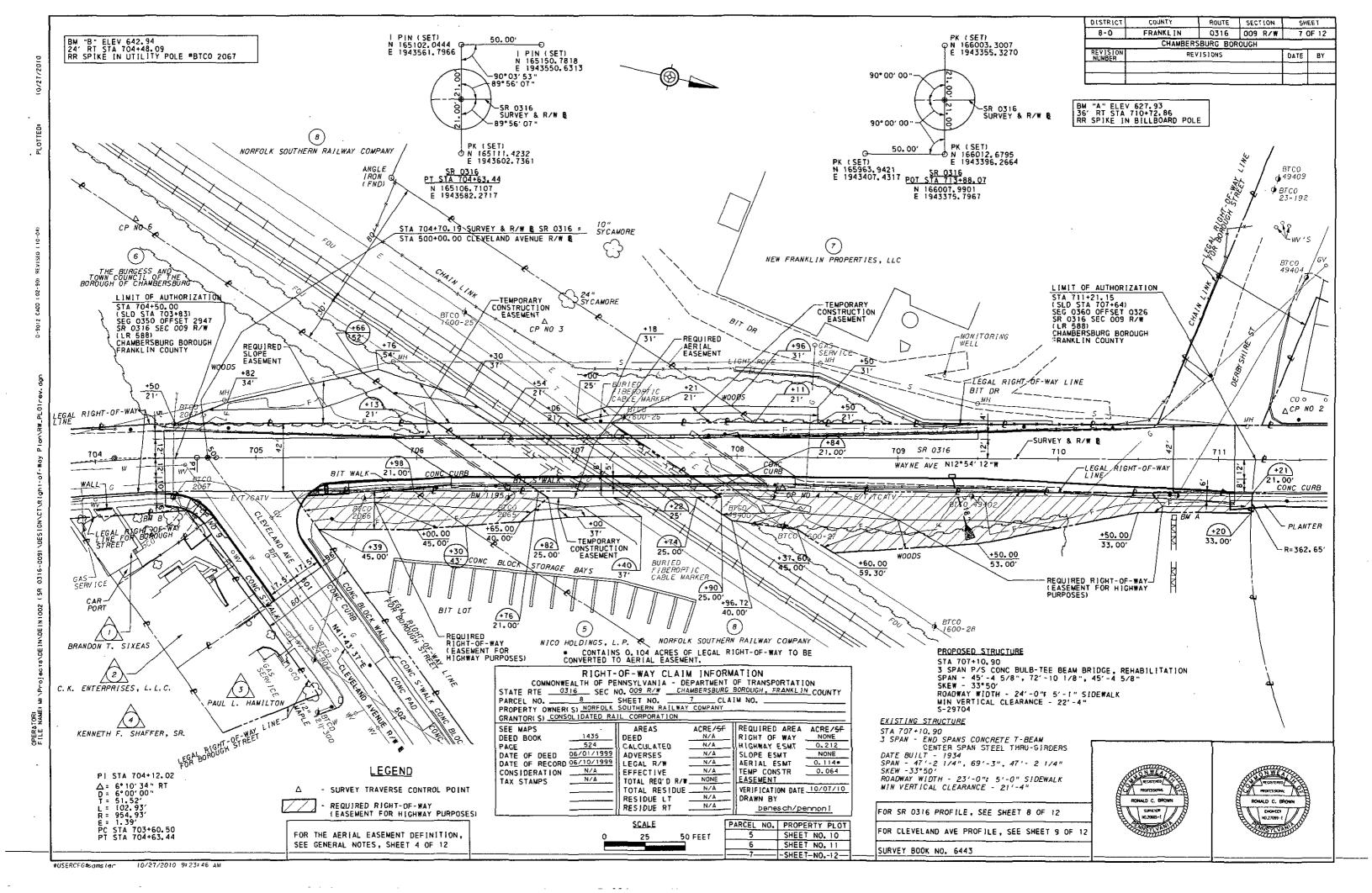
STA 708+17.64 TO STA 709+50.00 RT STA 707+97.71 TO STA 709+50.00 LT NTS

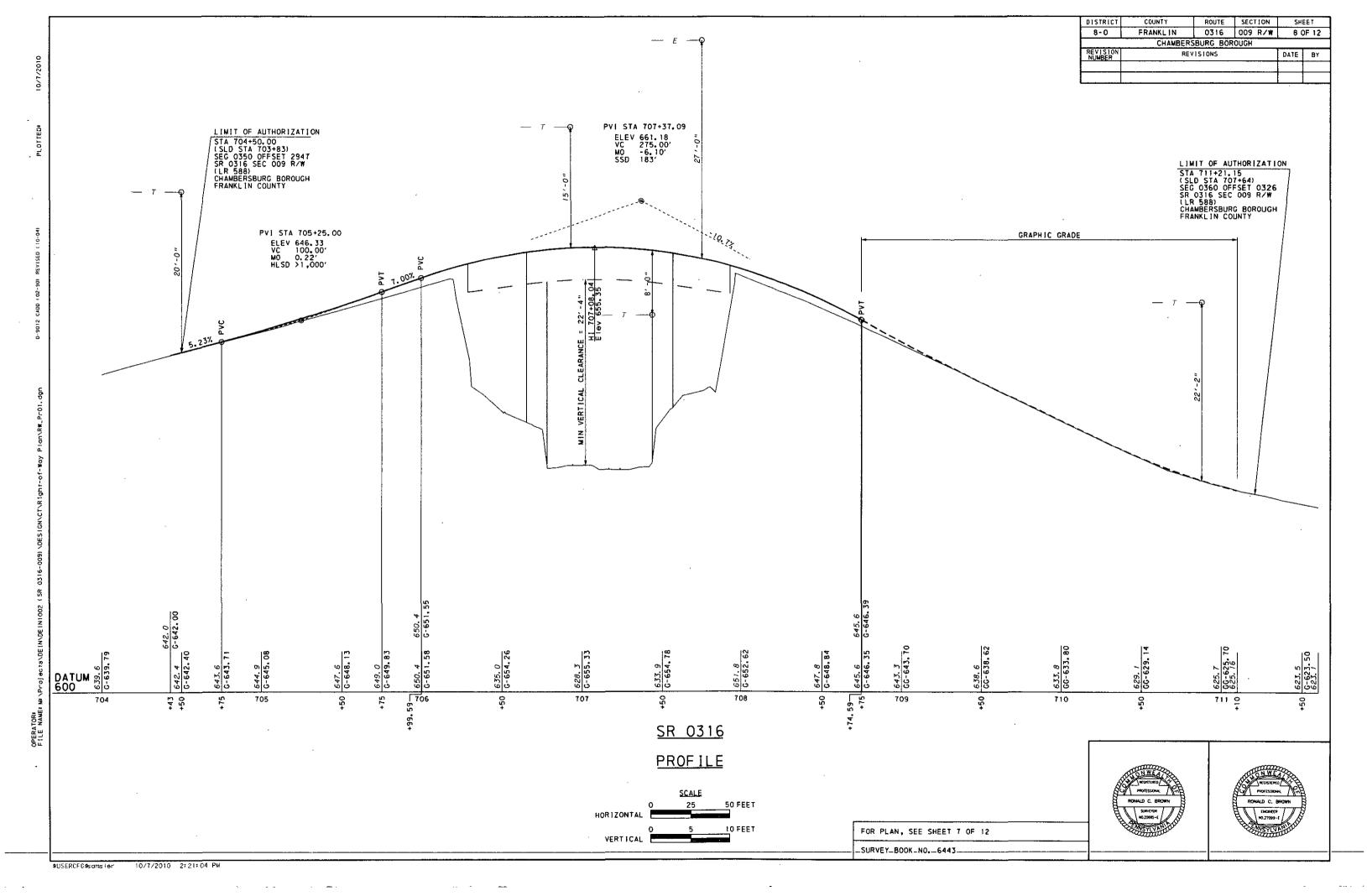


TYPICAL SECTION SR 0316
STA 709+50.00 TO STA 711+10.00 RT





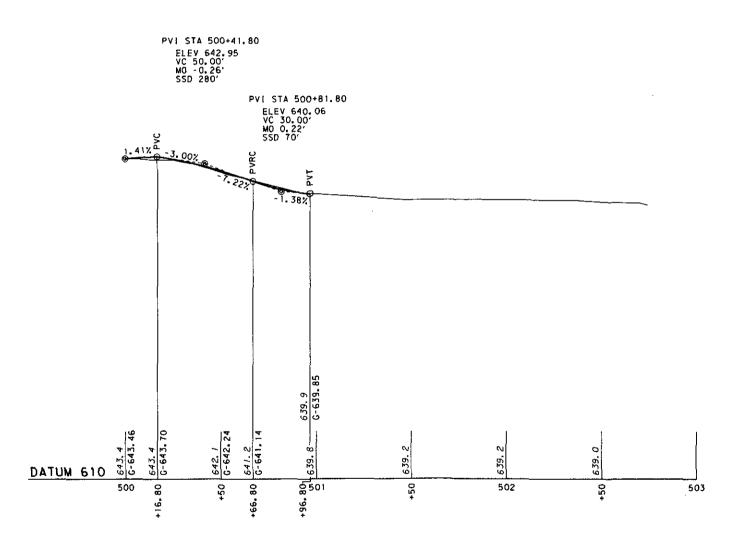




1012 CADD 102-90) REVISED, 110-

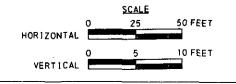
andein1002 (sr 0316-009)\design\ci\right-of-way plan\R™_PrO2,d


DISTRICT	COUNTY	ROUTE	SECT10N	TION SHEET		
8-0	FRANKLIN 0316 009 R/W			9 ()F 12	
CHAMBERSBURG BOROUGH						
REVISION NUMBER	RE	REVISIONS			BY	



CLEVELAND AVENUE

PROFILE



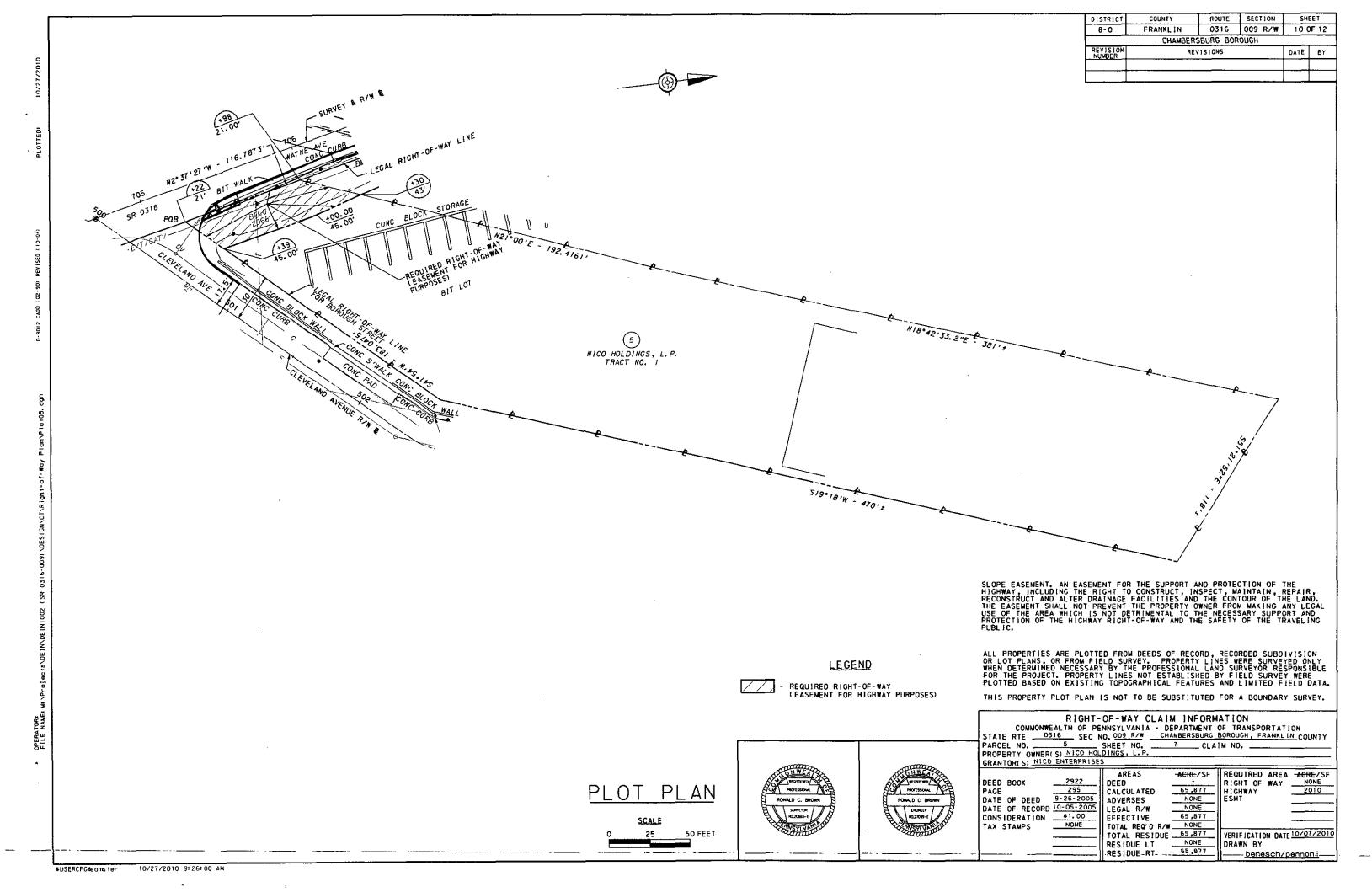


FOR PLAN, SEE SHEET 7 OF 12

SURVEY BOOK NO. 6443



\$USERCFG\$omelewsky 10/6/2010 2:03:35 PM



DISTRICT COUNTY ROUTE SECTION SHEET .8-0 FRANKLIN 0316 009 R/W 11 0F 12 CHAMBERSBURG BOROUGH REVISIONS DATE BY

SLOPE EASEMENT, AN EASEMENT FOR THE SUPPORT AND PROTECTION OF THE HIGHWAY, INCLUDING THE RIGHT TO CONSTRUCT, INSPECT, MAINTAIN, REPAIR, RECONSTRUCT ANDALTER DRAINAGE FACILITIES AND THE CONTOUR OF THE LAND. THE EASEMENT SHALLNOT PREVENT THE PROPERTY OWNER FROM MAKING ANY LEGAL USE OF THE AREA WHICH IS NOT DETRIMENTAL TO THE NECESSARY SUPPORT AND PROTECTION OF THE HIGHWAY RIGHT-OF-WAY AND THE SAFETY OF THE TRAVELING PUBLIC.

ALL PROPERTIES ARE PLOTTED FROM DEEDS OF RECORD, RECORDED SUBDIVISION OR LOT PLANS, OR FROM FIELD SURVEY. PROPERTY LINES WERE SURVEYED ONLY WHEN DETERMINED NECESSARY BY THE PROFESSIONAL LAND SURVEYOR RESPONSIBLE FOR THE PROJECT. PROPERTY LINES NOT ESTABLISHED BY FIELD SURVEY WERE PLOTTED BASED ON EXISTING TOPOGRAPHICAL FEATURES AND LIMITED FIELD DATA.

THIS PROPERTY PLOT PLAN IS NOT TO BE SUBSTITUTED FOR A BOUNDARY SURVEY.

RIGHT-UF-WAY CLAIM INFORMATION COMMONWEALTH OF PENNSYLVANIA - DEPARTMENT OF TRANSPORTATION STATE RIE 0316 SEC NO. 009 R/W CHAMBERSBURG BOROUGH, FRANKLIN COUNTY PARCEL NO. 5 SHEET NO. 7 CLAIN NO. PROPERTY OWNER(S) THE BURGESS AND TOWN COUNCIL OF THE BOROUGH OF CHAMBERSBURG GRANTOR(S) HILDA M. HAFER RIGHT-OF-WAY CLAIM INFORMATION

GRANTON 37 2012						
	438	AREAS	-ACRE /SF	REQUIRED		ACRE/SF
DEED BOOK		DEED		RIGHT OF	WAY	NONE
PAGE	363	CALCULATED	41,031	CHANNEL		NONE
DATE OF DEED	2-10-1953	ADVERSES	NONE	SLOPE		2784
DATE OF RECORD		LEGAL R/W	NONE			
CONSIDERATION	\$1000.00	EFFECTIVE	41,031			
TAX STAMPS	\$10,00	TOTAL REQ'D R/		<u> </u>		
		TOTAL RESIDUE		VERIFICATION	ON DATE	10/07/2010
		RESIDUE LT	41,031	DRAWN BY		
		.RESIDUE_RT	NONE	bene	sch/p	ennon i





NEW FRANKLIN PROPERTIES, LLC TRACT NO. I - 1684, 80,86517-95, W. 1. 11. E ADVERSE
CHAMBERSBURG ENGINEERING CO.
AND
THE PENNSYLVANIA RAILROAD CO.
DB 236 PG 8
0.279 ACRES ANGLÉ IRON (FND) TEMPORARY CONSTRUCTION EASEMENT CONC -PAD WAREHOUSE SMOKE STACK -WELL HOUSE SA 0316 TOS WAYNE AVE N12°54' 12 "W SURVEY & R/W &

TEMPORARY CONSTRUCTION EASEMENT, AN EASEMENT TO USE THE LAND AS NECESSARY DURING CONSTRUCTION OF THE PROJECT. THE EASEMENT IS REQUIRED ONLY UNTIL THE CONSTRUCTION OR WORK INDICATED BY THE PLAN IS COMPLETED, UNLESS SOONER RELINQUISHED IN WRITING BY THE DEPARTMENT.

ALL PROPERTIES ARE PLOTTED FROM DEEDS OF RECORD, RECORDED SUBDIVISION OR LOT PLANS, OR FROM FIELD SURVEY. PROPERTY LINES WERE SURVEYED ONLY WHEN DETERMINED NECESSARY BY THE PROFESSIONAL LAND SURVEYOR RESPONSIBLE FOR THE PROJECT. PROPERTY LINES NOT ESTABLISHED BY FIELD SURVEY WERE PLOTTED BASED ON EXISTING TOPOGRAPHICAL FEATURES AND LIMITED FIELD DATA.

THIS PROPERTY PLOT PLAN IS NOT TO BE SUBSTITUTED FOR A BOUNDARY SURVEY.

RIGHT-OF-WAY CLAIM INFORMATION COMMONWEALTH OF PENNSYLVANIA - DEPARTMENT OF TRANSPORTATION
STATE RTE 0316 SEC NO. 009 R/W CHAMBERSBURG BOROUGH, FRANKLIN COUNTY
PARCEL NO. 7 SHEET NO. 7 CLAIM NO. PARCEL NO. 7 SHEET NO. 7 CLAIM NO. PROPERTY OWNER(S) NEW FRANKLIN PROPERTIES, LLC
GRANTOR(S) CHAMBERSBURG ENGINEER(NG COMPANY

DEED BOOK PAGE

DEED 7-30-2002 DATE OF RECORD 7-31-2002 CONSIDERATION \$1.00 NONE

REQUIRED AREA ACRE/SF RIGHT OF WAY NONE AREAS ACRE/SF 7.658 CALCULATED NONE CHANNEL ADVERSES 0.279 NONE SLOPE 0,011 LEGAL R/W NONE TEMP CONSTR 7.379 EFFECTIVE AREA TOTAL REQ'D R/W NONE
TOTAL RESIDUE 7.379

DATE OF DEED TAX STAMPS

RESIDUE LT 7.379 NONE

VERIFICATION DATE 10/07/2010 DRAWN BY _benesch/pennoni.

PLOT PLAN

50

100 FEET



www.dot.state.pa.us

PA Department of Transportation Highway Design 2140 Herr Street Harrisburg, PA 17103-1699

P. O. Box 3265

Ms. Rosemary Chiavetta, Secretary Pennsylvania Public Utility Commission Harrisburg, PA 17105-3265

ZIP 17103 011D11618648 2010 NOV PA.P.U.C. SECRETARY'S BUREAU

777

AM 10: 25

Hasler

